April 23, 2019 Good Neighbor Program Update Dallas Love Field Airport



PURPOSE OF MEETING

- Provide an update on Good Neighbor Program (GNP)
- Present an update on various projects
 - Braniff Centre
 - Bluffview Intersection
 - Entry Road Enhancements
 - Runway Reconstruction
- Engage community on ideas for future GNP projects



WHAT IS THE GOOD NEIGHBOR PROGRAM?

- The GNP is our way to connect with the community and gather input for future projects and planning
- It encompasses all projects and activities outside of the runway and terminal
- We are an airport that happens to be in the middle of a community. However, our goal is to be a community that just happens to be located around an airport
- Supports City of Dallas' goals of developing livable, walkable and interconnected neighborhoods





WHAT IS THE GOOD NEIGHBOR PROGRAM?

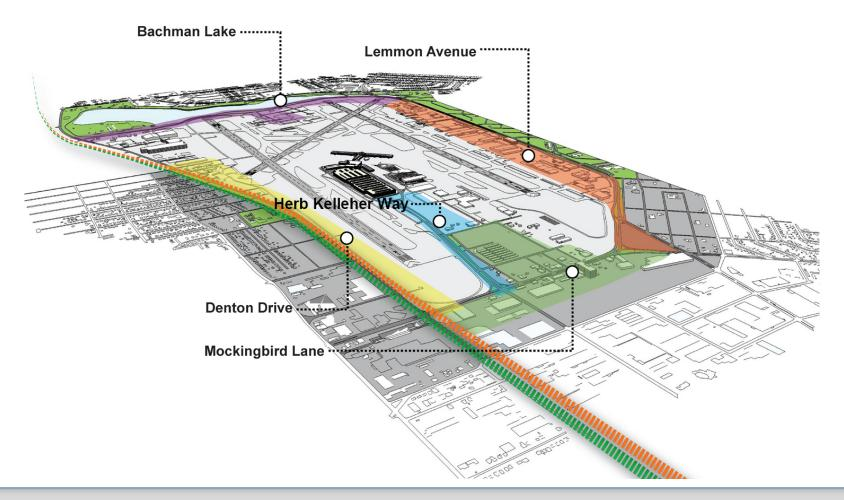
- GNP goals
 - Off-Airport urban design, landscaping & beautification
 - Encouragement of recreational activities including parks & trails
 - Signage and way-finding initiatives
 - Pedestrian improvements
 - Traffic improvements
 - Drainage improvements



Example of a viewing area



GOOD NEIGHBOR PROGRAM TARGET AREAS





HISTORY OF GOOD NEIGHBOR PROGRAM

- As part of the Master Plan Update, an initiative was developed in 2012 to enhance the physical and economic development of Dallas Love Field and its bordering neighborhoods
- The GNP initiative included a public involvement program intended to incorporate community input into the decisions made regarding development and improvements around Dallas Love Field



HISTORY OF GOOD NEIGHBOR PROGRAM CONT.

- A series of community meetings was held in 2012 and again in 2015 to gather the community's input
- The top three priorities identified at that time were:
 - Roadway landscaping and signage
 - Pedestrian connections (continuous sidewalks, connected recreational paths, high visibility crosswalks, signalized intersections, sidewalk lighting, etc.)
 - Buffers (visual and physical) around the airport



- Since 2015, a number of improvements have been made
- Specifically with respect to roadway landscaping and signage:
 - Greens and shrubbery planted near airport entrance
 - Irrigation and landscaping, including seasonal flowers, installed outside of Administration Building







- Pedestrian Connections
 - Sidewalks added along Mockingbird Avenue near Love Field entrance and from Herb Kelleher Way to Denton Drive





- Buffers
 - Updated chain-link to 8 foot wrought iron fence around perimeter of Love Field





- New signs were installed/upgraded along Lemmon Avenue
- 11 in total north and southbound





- Replaced and added several directional and regulatory signs within the airport perimeter that will provide clarification to customers
 - No U-Turn
 - No Left Turn
 - No Littering
 - Exit
- Signs were placed on Herb Kelleher Way and around the perimeter fence
- Updated signs will make it easier for customers to arrive and leave the airport and create a safer environment







 In response to community input, trees were recently trimmed along Lemmon Avenue







- A goal of the Good Neighbor Program is to enhance urban design, landscaping and beautification of our perimeter
- We actively work to enhance public spaces with art
 - Contrails art sculpture dedicated in 2017
 - Contrails is a site specific sculpture, inspired by the unique cloud forms created in the wake of a plane
- Travel + Leisure magazine ranked Dallas as one of the top airports in the U.S., specifically mentioning the public art program







COMMUNITY OUTREACH & ENGAGEMENT EVENTS

- In addition to physical improvements, we also host a number of events which benefit the community
 - Attend career days for elementary schools and colleges in DISD and surrounding cities
 - Attend seminars for retirees and speaks at the local recreation centers
 - Sponsor quarterly community events Community Movie Nights
 - 5K on the Runway (May 18, 2019)
 - Turn-Up event



RECENT DEVELOPMENT & PROJECTS

- Within the past several few months, a number of projects have been completed at Love Field
 - New cell phone lot was opened at Aubrey and Hawes Ave
 - Corner lot at Hawes & Herb Kelleher and Mockingbird has been opened to the Uber/Lyft drivers
 - Garage C opened on November 1, 2018 with almost 5,000 spaces on 9 levels of parking







RECENT DEVELOPMENT & PROJECTS CONT. THE BRANIFF CENTRE – 7701 LEMMON AVE.

- There is also private development occurring at the site of the old Braniff Centre
- Features executive terminals with private courtyard and parking entrance
- Includes:
 - Dealerships
 - Office space
 - Hangars
 - Restaurant
 - Some retail space



BRANIFF HEADQUARTERS - ca. 1958



RECENT DEVELOPMENT & PROJECTS CONT. THE BRANIFF CENTRE- PROPOSED RESTORATION





RECENT DEVELOPMENT & PROJECTS CONT. THE BRANIFF CENTRE-PROPOSED RESTORATION






RECENT DEVELOPMENT & PROJECTS CONT. THE BRANIFF CENTRE-PLANET LINCOLN SHOWROOM





RECENT DEVELOPMENT & PROJECTS CONT. BLUFFVIEW INTERSECTION

 Currently enhancing the pedestrian features at the intersection at Lemmon Avenue and Bluffview, along with operational improvements





- We are about to embark on a comprehensive plan to redesign the airport entryway
 - Project will include lighting, pedestrian paving, fencing, landscaping, signage and public art
 - Upgrades will be made to Herb Kelleher Way, Mockingbird Lane and Airdrome Drive
 - RFB for Complete Design expected be awarded by July/Aug 2019







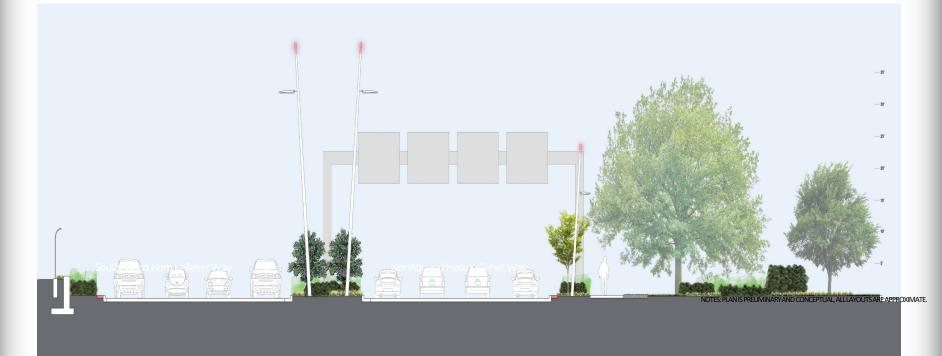


HERB KELLEHER WAY STREETSCAPE

NOTES: PLAN IS PRELIMINARY AND CONCEPTUAL, ALL LAYOUTS ARE APPROXIMATE.



24



HERB KELLEHER WAY STREETSCAPE - SECTION



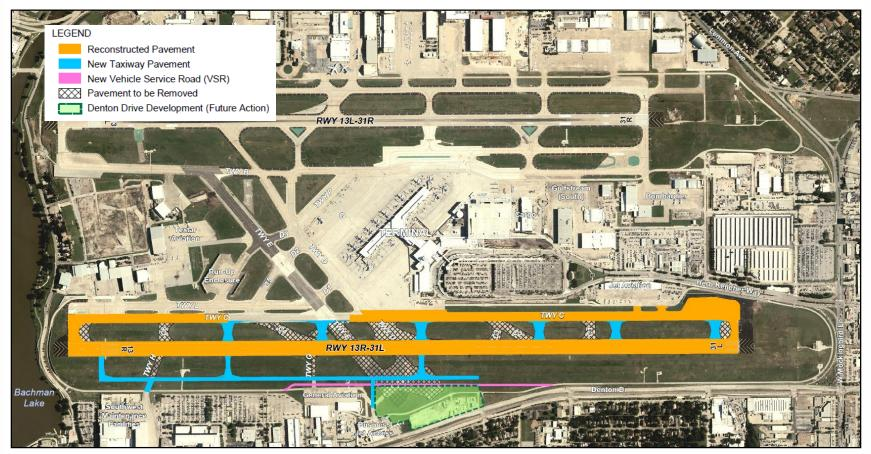
RECENT DEVELOPMENT & PROJECTS CONT. RUNWAY 13R-31L RECONSTRUCTION PROJECT

- We are also about to undertake reconstruction of Runway 13R-31L
- Why: The project is needed to address the condition of Runway 13R-31L, accompanying taxiway deficiencies to meet FAA design criteria and to reduce airfield inefficiencies
 - Runway overlay has performed beyond its effective 20-year design life per FAA pavement design criteria. Last major rehabilitation completed in 1990
 - Multiple taxiway pavements have also deteriorated to unacceptable levels
 - Multiple taxiway intersections with Runway 13R-31L include wide expanses of pavement that are not compliant with FAA taxiway geometry design criteria
 - Runway 13R-31L currently has a non-standard 400' wide safety area. The project will address this by regrading the safety area to comply with the FAA standard 500' wide safety area



RUNWAY 13R-31L RECONSTRUCTION PROJECT

As analyzed in the Draft Environmental Assessment





RECENT DEVELOPMENT & PROJECTS CONT. RUNWAY 13R-31L RECONSTRUCTION PROJECT

- Reconstruction will involve the full removal of all pavement
- The new runway will include recycled materials, including using the existing runway
- The project will include:
 - Removal of runway and <u>replacement within the same footprint and</u> <u>elevation</u>
 - New connectors to allow aircraft off the runway quickly
 - New drainage to allow the area to drain rapidly
- During reconstruction, all landings and takeoffs will occur on the Lemmon Ave runway (13L-31R)

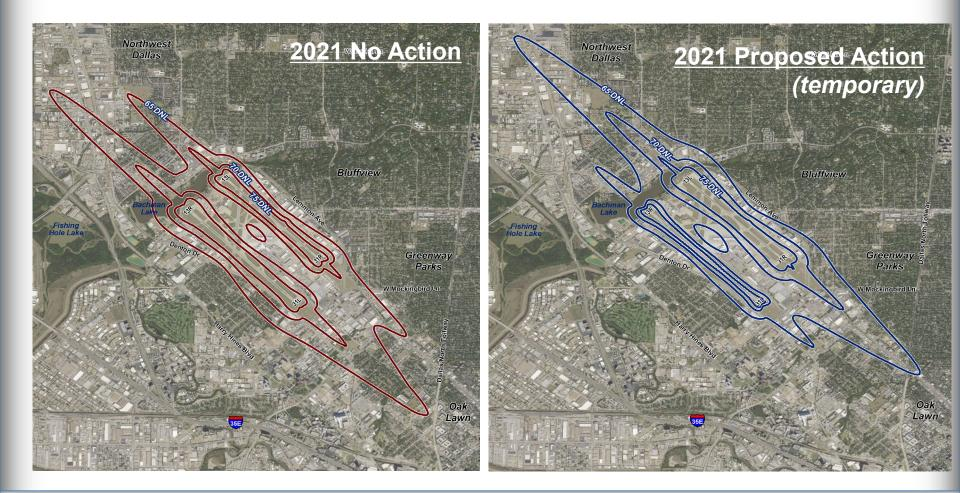


RECENT DEVELOPMENT & PROJECTS CONT. RUNWAY 13R-31L RECONSTRUCTION PROJECT

- Environmental Assessment (EA) conducted to analyze the impacts of construction
- Effects expected outside Airport fence
 - Establish construction entrance off Denton Drive near Gilford Street to mitigate impact of construction traffic on local roadways
 - Proposed improvements to stormwater drainage system and adherence to SWPPP during construction
 - No impacts to Bachman Lake or Shorecrest Drive
 - Construction emissions
 - Temporary noise impacts



RUNWAY 13R-31L RECONSTRUCTION PROJECT



Note: 65 DNL contour represents the federal standard for residential land use compatibility



30

RECENT DEVELOPMENT & PROJECTS CONT. RUNWAY 13R-31L RECONSTRUCTION PROJECT

- Draft EA Next Steps:
 - Respond to Comments in Preliminary Final EA (if any)
 - FAA Review of Preliminary Final EA
 - FAA will likely issue a Finding of No Significant Impact (FONSI) by end of April 2019
- Anticipated Construction Schedule
 - Late 2020 through early 2022
 - 9-month runway closure beginning early 2021
- The City will provide updates on the project via the DAL website and future Good Neighbor meetings
- Mailings will be sent to noise affected residents prior to construction



RECENT DEVELOPMENTS AND PROJECTS CONT. OTHER PROJECTS/DEVELOPMENTS AT LOVE FIELD

- As part of the Good Neighbor Program, we are looking at creating pocket parks, bike paths and a viewing area around Love Field
- DAL Streetscape Enhancements--Phase I Lemmon Avenue RFQ/RFP expected by May 2019
- In order to better hear from the community, we initiated community meetings with neighborhood HOAs
- Awarded 2018 Best Airport in customer experience by ASQ for North American Airports that serve 15-25 million passengers



COMMUNITY INPUT

- We are here tonight because we believe in being a good neighbor
- Are the priorities which were identified in 2015 of roadway landscaping, pedestrian connections and buffers around the airport still your top priorities?
- Are there other things you would like to see in terms of community connections?
- What else can we do to be a good neighbor?



CONTACT INFORMATION

Mark Duebner, Director of Aviation

214 670-6077

Dallas Love Field – Administration 7555 Lemmon Avenue Dallas, TX 75235-2852 Physical Address: 8008 Herb Kelleher, Dallas, TX 75235

Follow us—@dallaslovefield on Twitter, Facebook, Instagram, SnapChat, YouTube, & Pinterest

www.dallas-lovefield.com

Click on the Good Neighbor link www.goodneighborplan.com

